

KENTUCKY

www.kyvacations.com • 888-284-3718 • 606-376-3008

Big South Fork National River & Recreation Area www.nps.gov/biso • 606-376-5073

Yahoo Falls

One mile hike to the 113 ft, tallest waterfall in the state.

Blue Heron Coal Mining Camp Self guided outdoor interpretive museum with "ghost" structures and oral histories of the camp. Other features include canoe launch and hiking trails.

Bear Creek Horse Camp 23 developed campsites with electricity and bathhouse

and trail access.

Daniel Boone National Forest www.fs.fed.us/r8/boone/districts/stearns • 606-376-5323

Barren Fork Interpretive Trail

Listed on the National Register of Historic Places, this 1900 s coal mining community now offers hiking trails, horse camp, and exhibits along the historic and cultural interpretive trail.

Satural Arch Scenic Area

This 50 X 90 ft arch has scenic overlooks, picnic sites and shelters, amphitheater, and hiking trails.

6 Rock Creek

This designated KY State Wild River hosts great rainbow and brown trout fishing.

Stearns National Historic District

Stearns was the hub for industry and played a major role in the development of the local economy for much of the 20th century. Listed on the National Register of Historic Places now features the local museum. restaurants, scenic railway, gift shops and more.



Big South Fork Scenic Railway

Offers train excursions April through December. www.bsfsry.com • 800-462-5664

McCreary County Museum

Local history museum highlighting the early pioneer era to the boom times of the industrial age. www.mccrearymuseum.com • 606-376-5730



OTHER AREA ATTRACTIONS...

Barthell Coal Mining Camp Guided Tours available April through November. www.barthellcoalcamp.com • 888-550-5748

 Falls 4-H Mountain Craft Center Hand crafted furniture, guilts, and more by local artisans

www.mountaincraftcenter.com • 606-376-3463

McCreary County Attractions

6 Rock Creek

7 Big South Fork Scenic Railway

10 Falls 4-H Mountain Craft Center

8 McCreary County Museum

9 Barthell Coal Mining Camp

14 Laurel River Lake and

17 Sheltowee Trace Outfitters

Recreation Area

15 Grove Marina

16 The Golf Course

1 Yahoo Falls

- 2 Blue Heron Coal Mining Camp
- 3 Bear Creek Horse Camp 4 Barren Fork Interpretive Trail
- 5 Natural Arch Scenic Area

Whitley County Attractions

- **11** Bills Riding Stables
- 12 Cumberland Falls State Resort Park
- **13** Canoe the Cumberland River

Williamsburg Attractions

- **18** University of the Cumberlands
- **19** Cumberland River
- 20 Cumberland Museum including Henkelmann s Wildlife Museum
- **21** Kentucky Splash Water Park **Convention Center** Old Fashion Trading Days


Corbin Attractions

- 22 Sweet Hollow Public Golf
- Course 23 Sanders Cafe and Museum
- / KFC Restaurant
- **24** Engineer Street Bridge
- 25 Miller Park Disc Golf Course
- For Cumberland Falls State Resort Park Information Hwy 90 West, Corbin, KY 40701 Please call 800-325-0063 **Our Location** In Kentucky



Paid in part by the Kentucky Department of Travel and Tourism

Cumberland Falls Regional Activity Map Create Your Own Adventure!



- 4th of July Celebration
 - Jeep Jamboree USA Summer Downtown Block Parties Christmas in a Small Town Family Reunions, Homecomings Athletic Events Block Parties

26 Scenic Creekwalk

29 Corbin Speedway

30 The Arena

27 Public Recreation Center


28 Historic Downtown District

31 Tri-County Country Club

Daniel Boone

National Forest

Cumberland Falls Country





Bills Riding Stables (606) 528-2066

Cumberland Falls State Resort Park (800) 325-0063



Canoeing the Cumberland

Laurel River Lake and **Recreation Area**



Grove Marina www.grovemarina.com



The Golf Course (606) 549-4215



www.cumberlandfallscountry.com

WILLIAMSBURG, KENTUCKY Galeway-to-theCumberlands Events

Kentucky Splash Water Park

-Area Attractions-


University of the Cumberlands * Laurel Lake Cumberland Falls State Park * Cumberland River *Big South Fork National Recreational Area *Lake Cumberland * Cumberland Museum including Henkelmann's Wildlife Museum

University

of the

Cumberlands

Old Fashion Trading Days 4th of July Celebration Jeep Jamboree USA Summer Downtown Block Parties Christmas in a Small Town



Cumberland Falls





For more information on tourist attractions in the

Williamsburg Tourism Commission PO Box 2 Williamsburg, KY 40769 1-75 Exit 11 (606) 549-0530 (800) 552-0530

Williamsburg area contact: www.williamsburgky.com e-mail: wtour@bellsouth.net

Adventures in Corbin

606-528-8860 • www.corbinkytourism.com



- Sweet Hollow Public Golf Course
- Colonel Sanders Cafe and Museum -- Birthplace of
 - Kentucky Fried Chicken
- Engineer Street Bridge
- Miller Park Disc Golf Course
- Scenic Creekwalk
- 27 Public Recreation Center
- Bistoric Downtown District
 - Orbin Speedway
 - I The Arena
 - Tri-County Country Club



now

Corbin is a vibrant small town conveniently located on Interstate 75 in beautiful Southeastern Kentucky. Home to Cumberland Falls and Laurel Lake, it s perfect for outdoor enthusiasts. We're the birthplace of Kentucky Fried Chicken and the Sanders Cafe and Museum is a must see! Our downtown revitalization efforts are paying dividends with new restaurants and quaint shops to discover. The newly constructed 5000 seat Arena is a great place for concerts, rodeos, monster trucks, and more! For entertainment, shopping, and dining, come and see what Corbin's up to